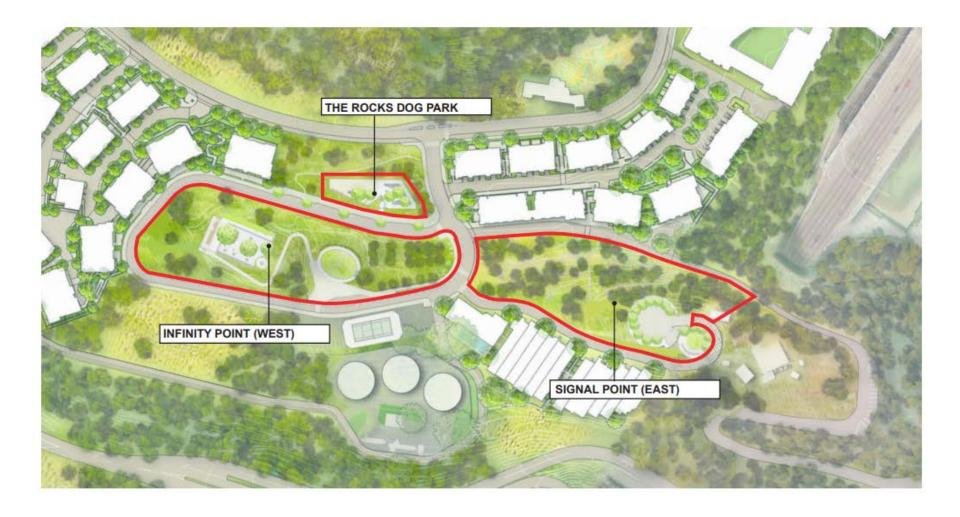


TIDA BOARD UPDATE YERBA BUENA ISLAND PARK IMPROVEMENTS

Yerba Buena Island Park Improvements

YBI PARK LOCATIONS



YBI PARKS: MILESTONES

The Rocks Dog Park

Plans Approved
 August 25, 202 I

Start Date
 September 7, 2021

Substantial Completion
 April 2022

Signal Point Park

Plans Approved
 August 16, 2021

Start Date
 August 27, 2021

Substantial Completion
 June 2022

Infinity Point & Saddle Park

Decommissioning 2MG Water Tank
 March 2022

Infinity Point Target NTP Issuance April 2022

Infinity Point Start April 2022


Infinity Point Construction Completion January 2023




THE ROCKS DOG PARK: SITE PLAN




THE ROCKS DOG PARK: CONSTRUCTION PROGRESS



THE ROCKS DOG PARK: CONSTRUCTION CONT.





THE ROCKS DOG PARK:TRANSPLANT TREE




THE ROCKS DOG PARK: CONSTRUCTION CONT.






THE ROCKS DOG PARK: BENCHES AND STAIRS



THE ROCKS DOG PARK: CONCRETE AND FENCE







DOG PARK: LOOKING TOWARDS THE BRISTOL





SIGNAL & INFINITY POINT PARKS: OVERALL SITE PLAN

Infinity Point

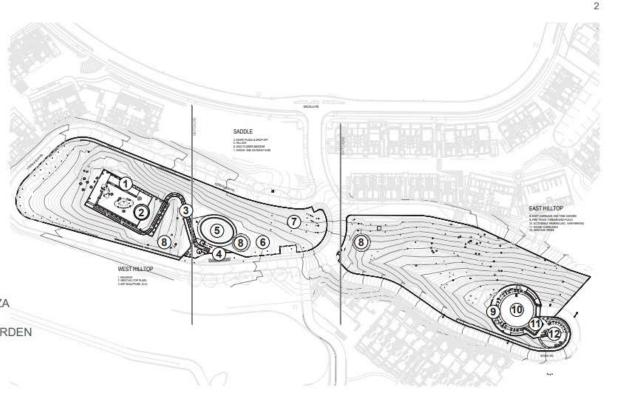
- 1. WEST HILLTOP PLAZA
- 2. SUGIMOTO SCULPTURE
- 3. WALKWAY

Infinity Point

- 4. ENTRY PLAZA & DROP OFF
- 5. HILLOCK
- 6. WILD FLOWER MEADOW
- 7. GROVE AND GATEWAY SIGN

Signal Point

- 8. HERITAGE TREES
- 9. ROUND OVERLOOKS
- 10. FIRE TUCK TURNAROUND PLAZA
- 11. ACCESSIBLE PARKING
- 12. EAST OVERLOOK & "TANK" GARDEN





SIGNAL POINT: RENDERING




SIGNAL POINT: RENDERING



SIGNAL POINT: CONSTRUCTION PROGRESS



SIGNAL POINT: WATER TANK DEMO






SIGNAL POINT: FOOTINGS FOR RADIUS WALL





SIGNAL POINT: SHOTCRETE





SIGNAL POINT: RADIUS AND LOWER RETAINING WALL



INFINITY POINT: RENDERING



INFINITY POINT: RENDERING

