Map 3 A and 3 B; March 25, 2022

Maps 3 A and 3 B were drawn to adhere to the following Task Force direction. This direction was based off changes the Task Force requested be made to Map 2 B:

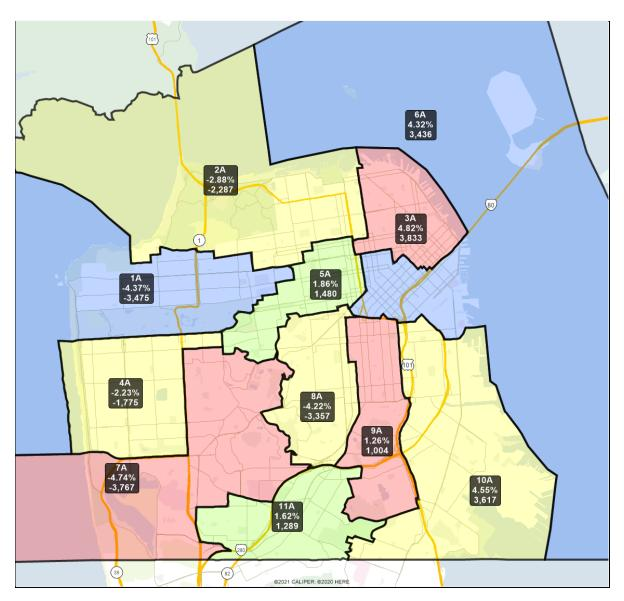
- Keep Bernal Heights whole in D9, using the publicly-submitted Community of Interest definition for Bernal Heights
- Use flexibility at the boundary between D8 and D9, trying to keep Guerrero as the boundary at the north the districts
- Keep North Beach whole, using the publicly-submitted Community of Interest definition for North Beach
- Map one version of the districts with D6 drawn to include the Tenderloin with South Beach ad Mission Bay
- Map one version of the districts with D6 drawn to include the eastern waterfront communities of East Cut, Rincon Hill, South Beach, and Mission Bay

The boundaries of publicly submitted Communities of Interest were respected when possible in the creation of both maps.

Each of the first three goals outlined above was accomplished in Map 3 A. Map 3 A was drawn to include the Tenderloin with South Beach and Mission Bay in district 6A.

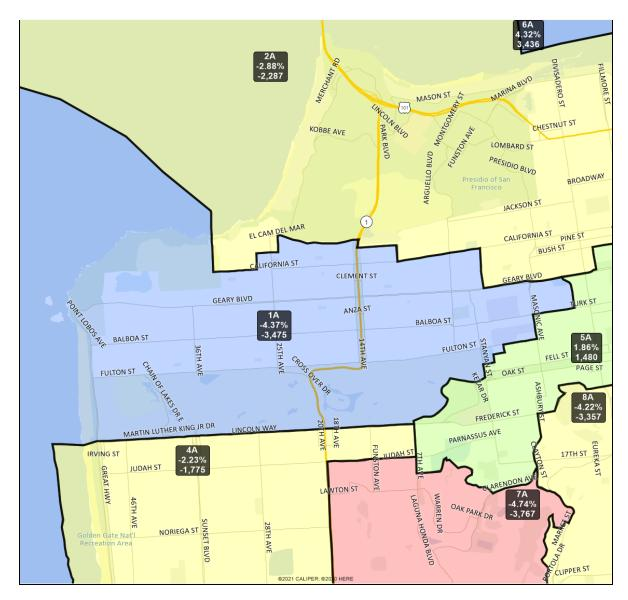
Each of the first three goals outlined above was also accomplished in Map 3 B. Map 3 B was drawn to include the eastern waterfront communities of East Cut, Rincon Hill, South Beach, and Mission Bay in district 6B. To implement this direction while adhering to goals outlined above, the Tenderloin is included in district 5B in this visualization, resulting in significant changes to the make-up of district 5B and surrounding districts to balance population.

Map 3 A; March 25, 2022



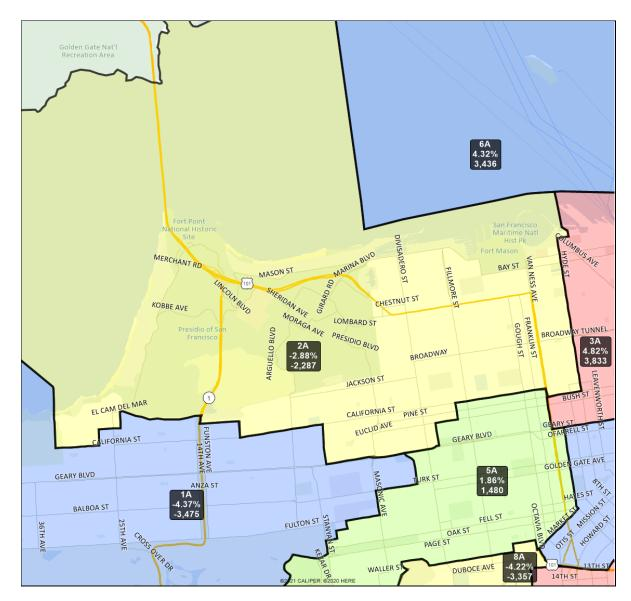
District label shows district name, % deviation, total deviation...

Map 3 A; March 25, 2022



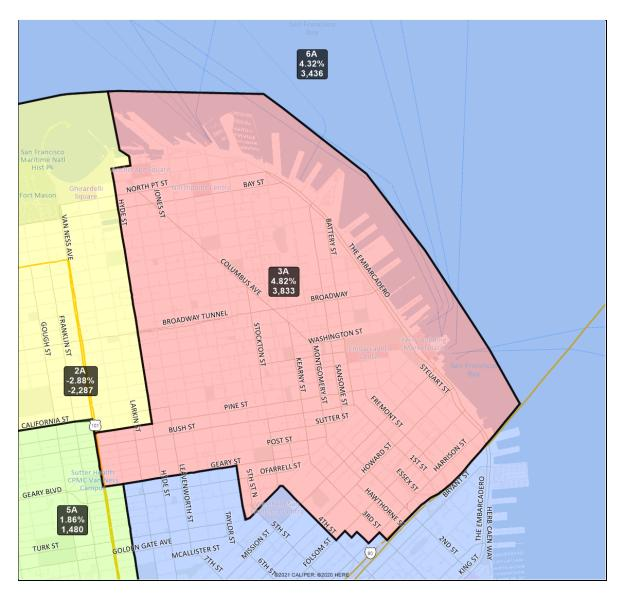
District label shows district name, % deviation, total deviation..

Map 3 A; March 25, 2022



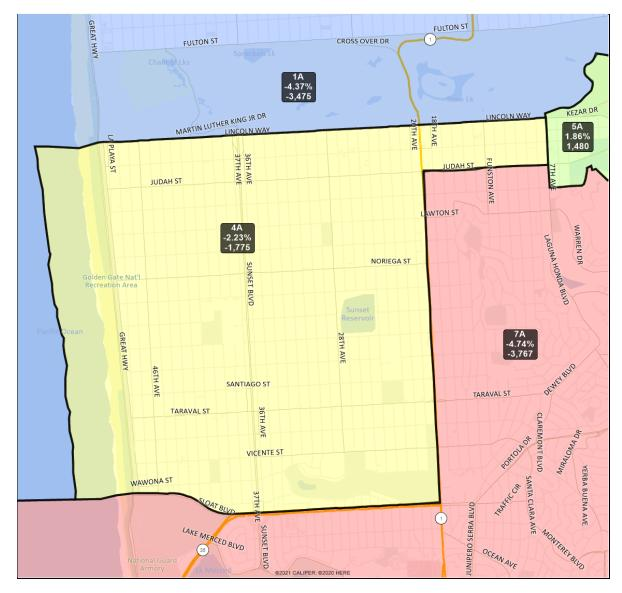
District label shows district name, % deviation, total deviation..

Map 3 A; March 25, 2022



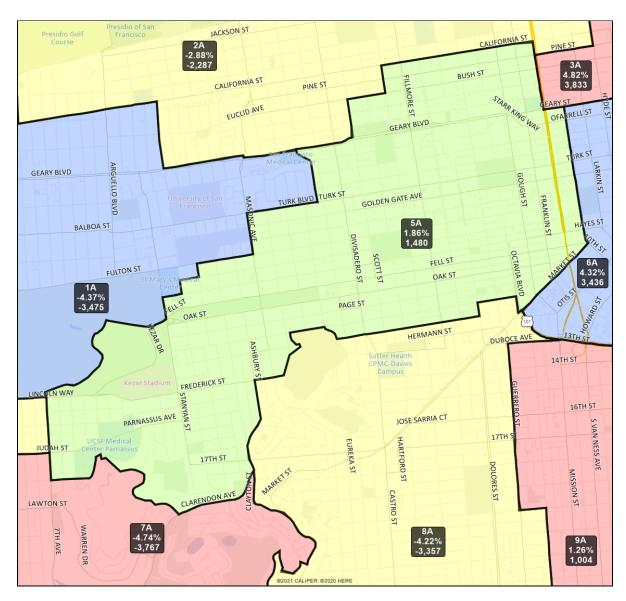
District label shows district name, % deviation, total deviation..

Map 3 A; March 25, 2022



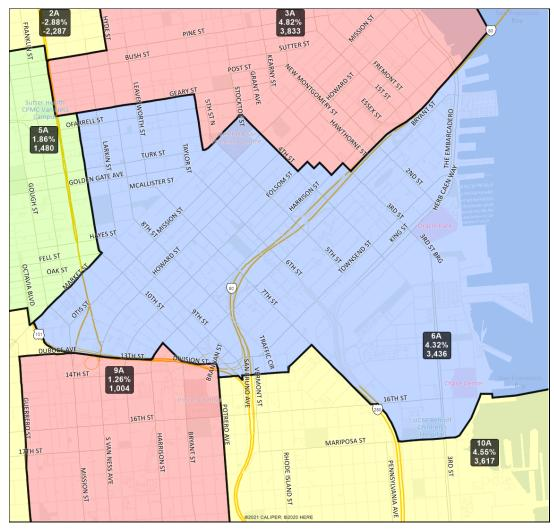
District label shows district name, % deviation, total deviation..

Map 3 A; March 25, 2022



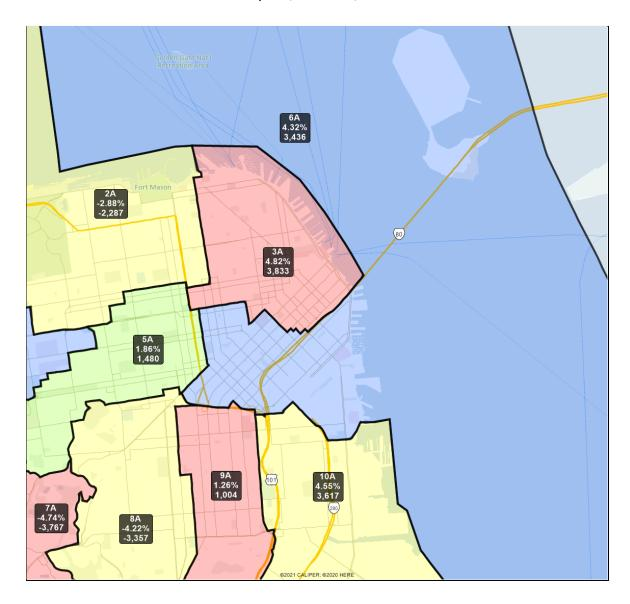
District label shows district name, % deviation, total deviation..

Map 3 A; March 25, 2022



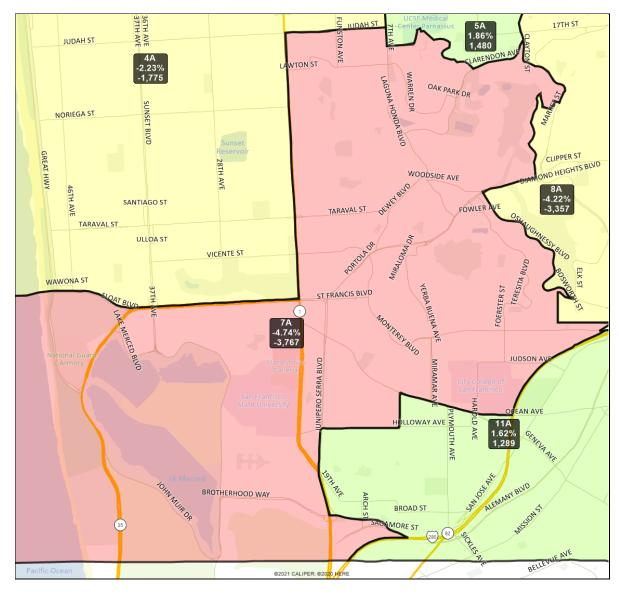
6A detail

Map 3 A; March 25, 2022



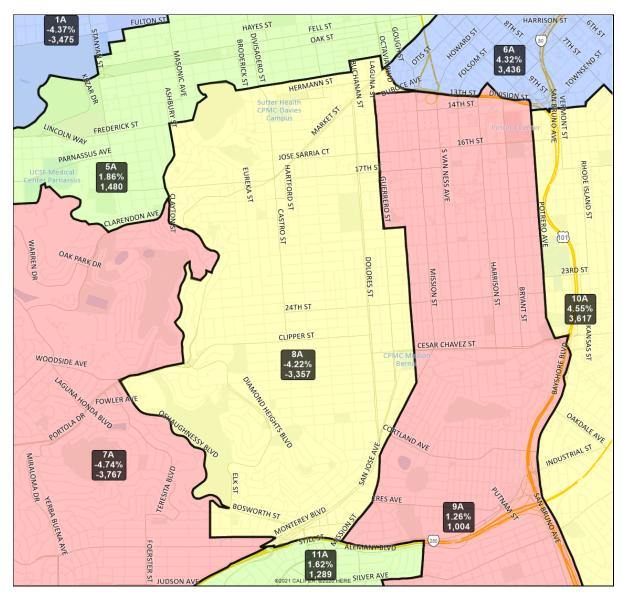
District label shows district name, % deviation, total deviation...

Map 3 A; March 25, 2022



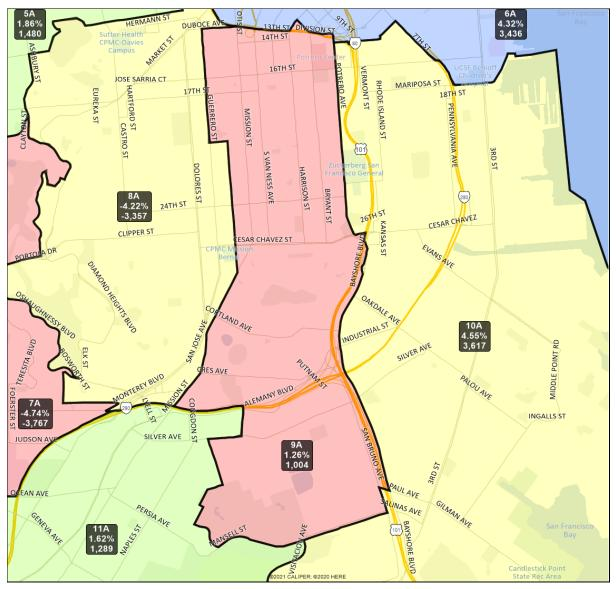
District label shows district name, % deviation, total deviation..

Map 3 A; March 25, 2022



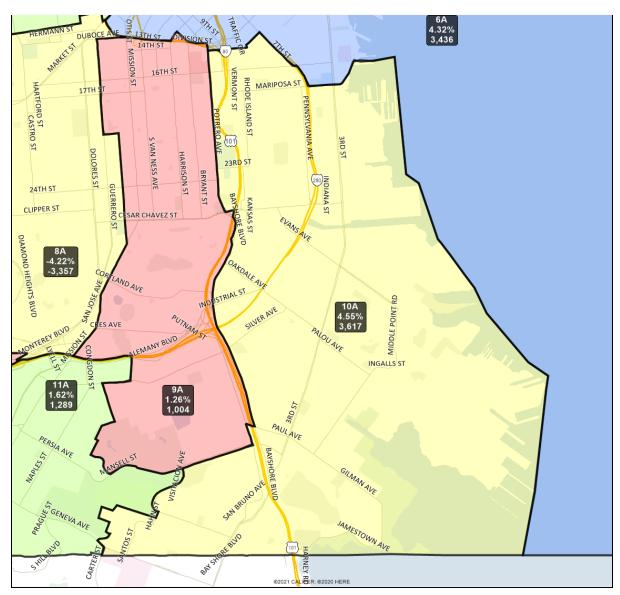
District label shows district name, % deviation, total deviation..

Map 3 A; March 25, 2022



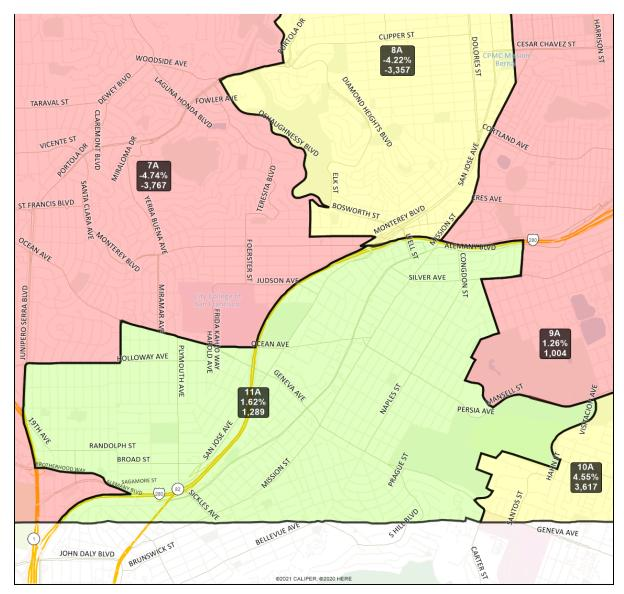
District label shows district name, % deviation, total deviation..

Map 3 A; March 25, 2022



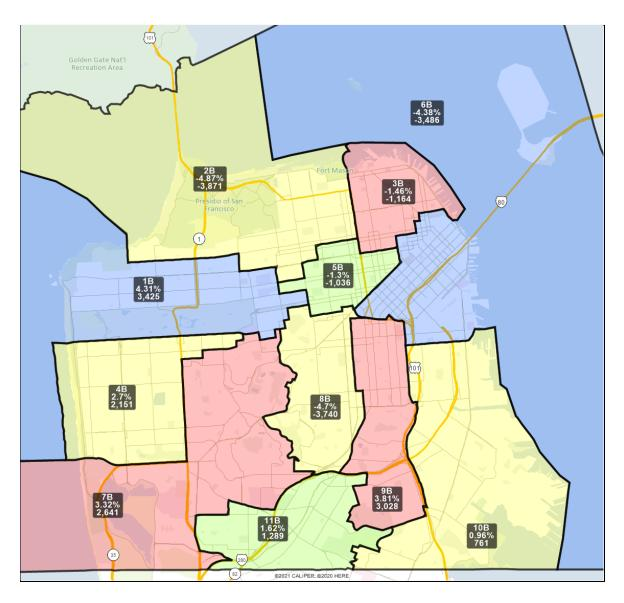
District label shows district name, % deviation, total deviation..

Map 3 A; March 25, 2022



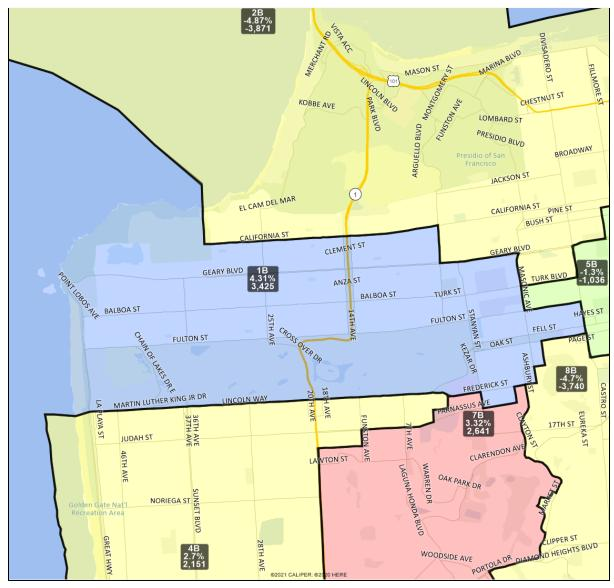
District label shows district name, % deviation, total deviation..

Map 3 B; March 25, 2022



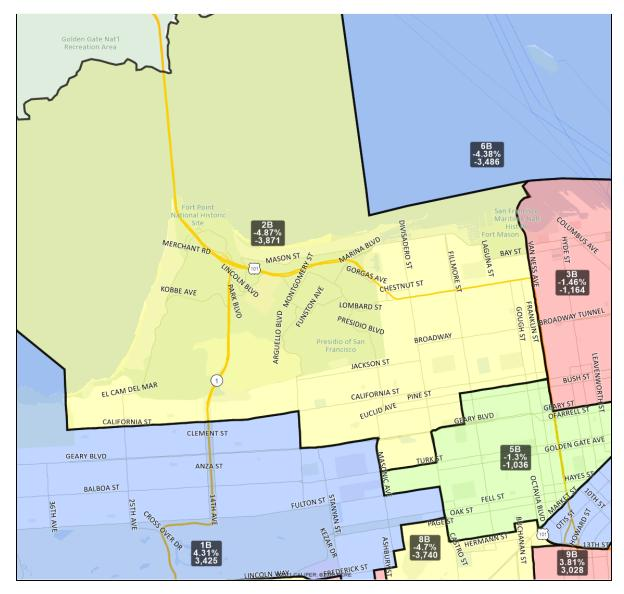
District label shows district name, % deviation, total deviation...

Map 3 B; March 25, 2022



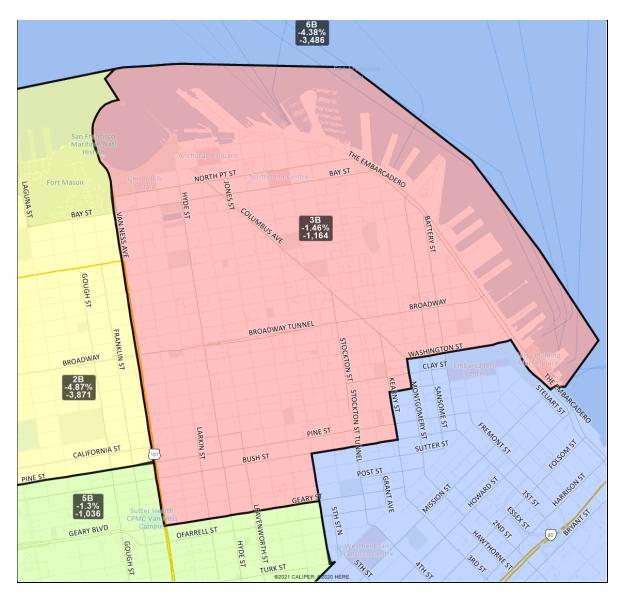
District label shows district name, % deviation, total deviation..

Map 3 B; March 25, 2022



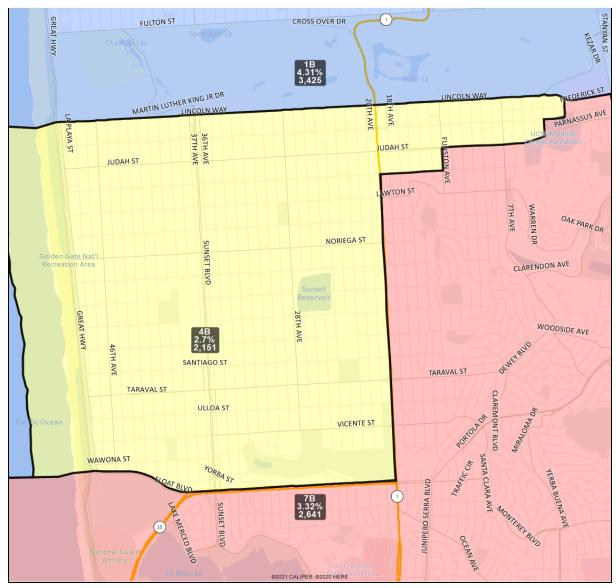
District label shows district name, % deviation, total deviation..

Map 3 B; March 25, 2022



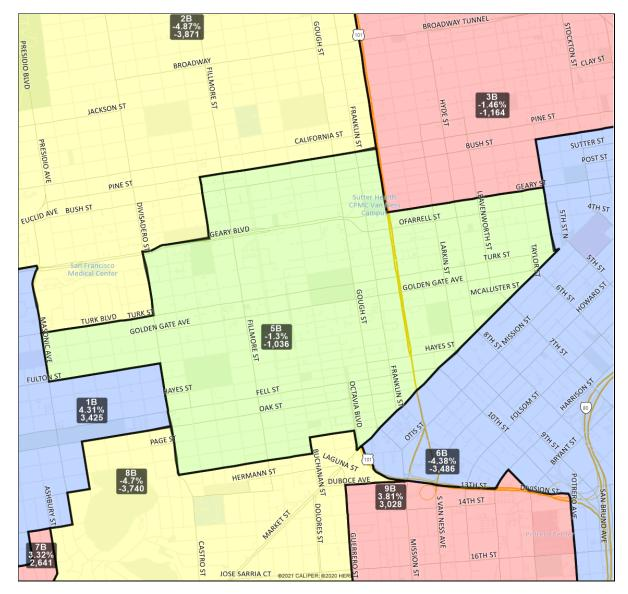
District label shows district name, % deviation, total deviation..

Map 3 B; March 25, 2022



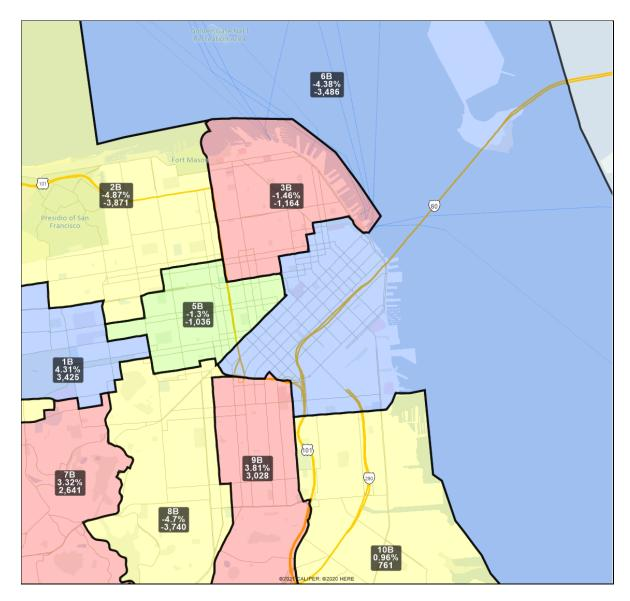
District label shows district name, % deviation, total deviation..

Map 3 B; March 25, 2022



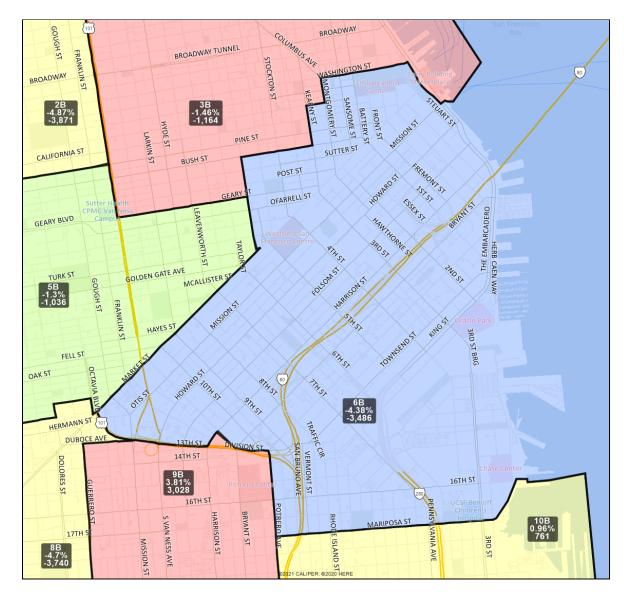
District label shows district name, % deviation, total deviation..

Map 3 B; March 25, 2022



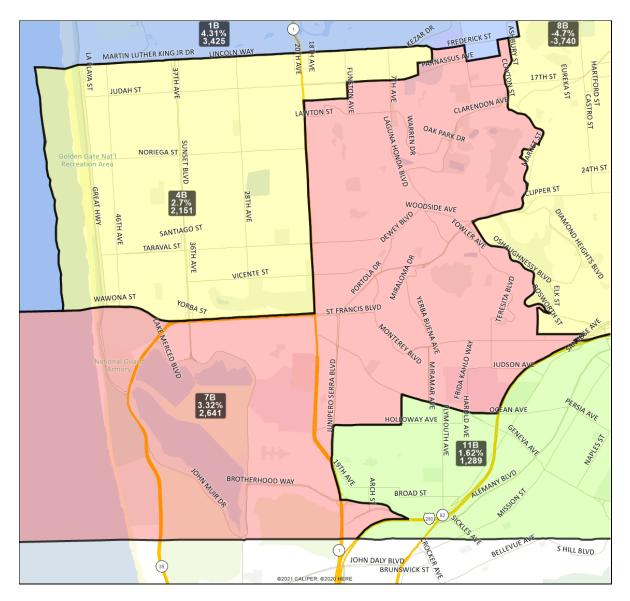
District label shows district name, % deviation, total deviation..

Map 3 B; March 25, 2022



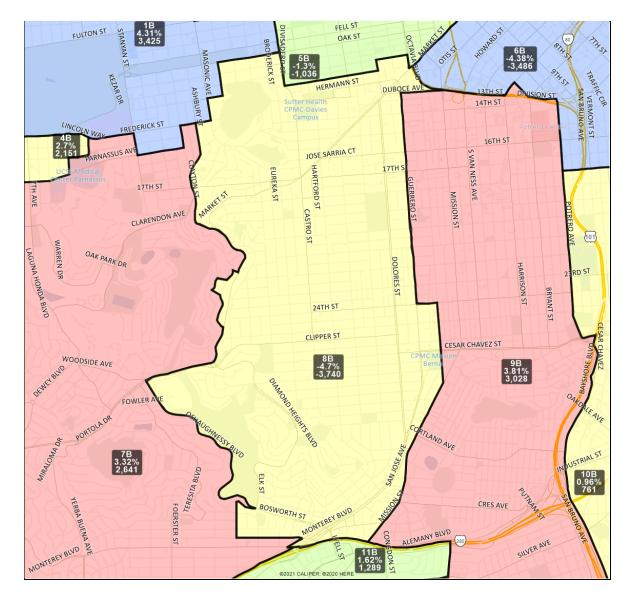
District label shows district name, % deviation, total deviation..

Map 3 B; March 25, 2022



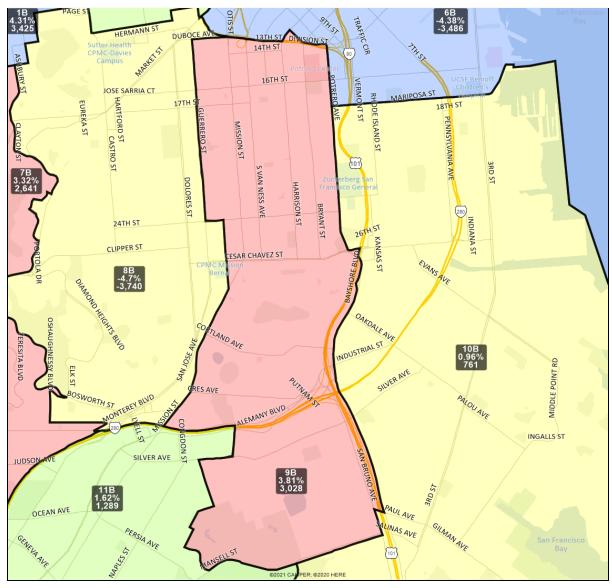
District label shows district name, % deviation, total deviation..

Map 3 B; March 25, 2022



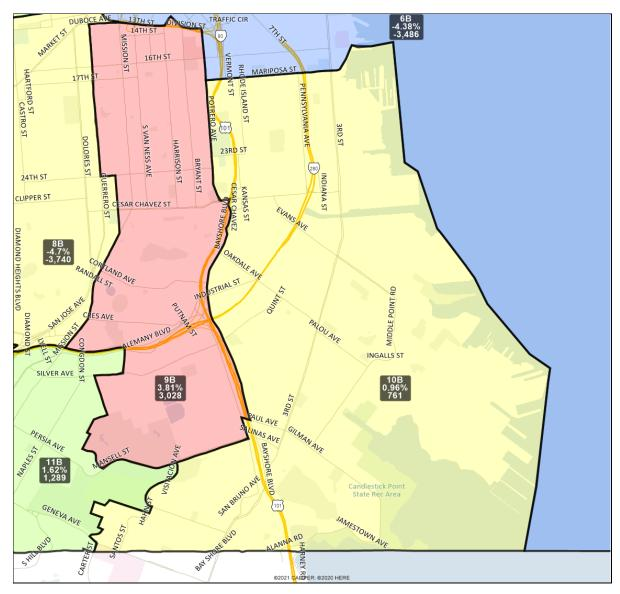
District label shows district name, % deviation, total deviation..

Map 3 B; March 25, 2022



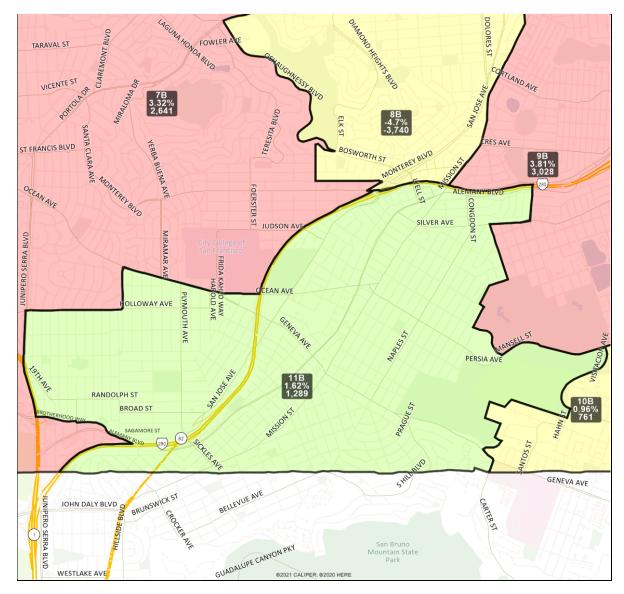
District label shows district name, % deviation, total deviation..

Map 3 B; March 25, 2022



District label shows district name, % deviation, total deviation..

Map 3 B; March 25, 2022



District label shows district name, % deviation, total deviation..